### **RANCHO SANTIAGO COMMUNITY COLLEGE DISTRICT**



#### **ADDENDUM NO. 2**

Bid #1422 Lots 2 and 7 Crosswalk Improvements Project at Santiago Canyon College

Address: 8045 East Chapman Avenue, Orange CA 92869

Project ID #2739.6, DSA #04-0420877

June 16, 2022

Owner: Rancho Santiago Community College District 2323 North Broadway, Room 112 Santa Ana, California 92706

Bid #1422 Lots 2 and 7 Crosswalk Improvements Project at Santiago Canyon College Project ID #2739.6, DSA #04-0420877 Rancho Santiago Community College District Rev180907 Addendum No. 2 Page 1 of 2

## RECEIPT OF THIS ADDENDUM MUST BE ACKNOWLEDGED ON BID FORM WHEN SUBMITTED

The following changes, additions, deletions or corrections shall become a part of the Contract Documents for the project named on the previous page and all other conditions shall remain the same. The Bidders shall be responsible for transmitting this information to all affected Subcontractors and Suppliers, prior to the closing of Bids. Prospective Bidders shall acknowledge receipt of all Addenda in the space provided on the Bid Proposal Form by the number (list every addenda). Failure to do so shall deem the Bid Proposal as non-responsive and subject the Bidder to disqualification.

#### Item No. AD 2-1: Response to RFIs

The following provides a response to the Bidder's Request for Information (RFI). See attached a total of two (2) RFI responses.

Enclosed: RFI #1 and RFI #2

#### Item No. AD 2-2: Clarification for Bidders

See attached Addendum 2 from SVA Architects.

Enclosed: Two (2) pages for the narrative and two (2) pages for the drawings.

This is the end of Addendum No. 2

### Item No. AD 2-1: Response to RFI #1

#### PRE-BID CLARIFICATION FORM

(Email this completed form to FacilitiesBid@rsccd.edu. See Instructions to Bidders.)

PROJECT NAME:		Barrier Removal Lots 2 and 7 Crosswalk Improvements Project at Santiago Canyon College				
PROJECT NUMBER:		2739.6 BID		NUMBER:	1422	
EMAIL TO: facilitiesbid@rsccd.edu						
DATE:						
FROM:	Corner Keystor	e Construction Corporation	EMAIL:	office@cornerkeystone.com		
SPEC SECTION:			DRAWING NUMBER:			
REQUESTE	D CLARIFICAT	TION:				
RESPONSE TO CLARIFICATION:						
The Engineer's estimate is between \$320,000.00 - \$360,000.00						
Responded	to by RSCCD, 6,	/16/2022				

Attach additional numbered sheets as necessary; however, only one (1) request shall be contained on each submitted form.

#### END OF DOCUMENT

Rancho Santiago Community College District Bid #142 Barrier Removal Lots 2 and 7 Crosswalk Improvements at Santiago Canyon College Project ID#2739.6, DSA#04-120877 Page **17** of **61** 

### Item No. AD 2-1: Response to RFI #2

#### PRE-BID CLARIFICATION FORM

(Email this completed form to FacilitiesBid@rsccd.edu. See Instructions to Bidders.)

AME:	Barrier Removal Lots 2 and 7 Crosswalk Improvements Project at Santiago Canyon College					
UMBER:	2739.6		BID	NUMBER:	1422	
EMAIL TO: facilitiesbid@rsccd.edu						
6/08/202	2					
Armstron	Armstrong Cal Builders Inc.		IL:	bidding@arms	trongcalbuilders.com	
		DRAWIN	NG			
O CLARIFICAT	TION:					
e advise on p	roject estimate for this proje	ct.				
TO CLARIFICA	ATION:					
The Engineer's estimate is between \$320,000.00 - \$360,000.00						
Responded to by RSCCD, 6/16/2022						
	JMBER: facilitiesbid@) 6/08/202 Armstror D CLARIFICAT advise on p CLARIFICAT TO CLARIFICA heer's estimate is	JMBER: 2739.6   facilitiesbid@rsccd.edu 6/08/2022   Armstrong Cal Builders Inc.   D CLARIFICATION:   e advise on project estimate for this project   FO CLARIFICATION:   neer's estimate is between \$320,000.00 - \$360,000	JMBER: 2739.6   facilitiesbid@rsccd.edu 6/08/2022   Armstrong Cal Builders Inc. EMA   DRAWI NUMBE   D CLARIFICATION: EMA   advise on project estimate for this project. FO CLARIFICATION:   TO CLARIFICATION: EMA   advise on project estimate for this project. EMA	JMBER: 2739.6 BIE   facilitiesbid@rsccd.edu 6/08/2022   Armstrong Cal Builders Inc. EMAIL:   DRAWING NUMBER:   D CLARIFICATION: Drawing   e advise on project estimate for this project. FO CLARIFICATION:   FO CLARIFICATION: Email for this project.	JMBER: 2739.6 BID NUMBER:   facilitiesbid@rsccd.edu 6/08/2022   Armstrong Cal Builders Inc. EMAIL: bidding@arms   DRAWING NUMBER: D   D CLARIFICATION: Drawise on project estimate for this project. D   FO CLARIFICATION: Email for this project. Email for this project.	

Attach additional numbered sheets as necessary; however, only one (1) request shall be contained on each submitted form.

#### END OF DOCUMENT

Rancho Santiago Community College District Bid #1422 Barrier Removal Lots 2 and 7 Crosswalk Improvements at Santiago Canyon College Project ID#2739.6, DSA#04-120877 Page **17** of **61** 



Item No. AD 2-2: Clarification for Bidders

SVA Architects, Inc.

6 Hutton Centre Drive, Suite 1150 Santa Ana, California 92707 T 949.809.3380

info@sva-architects.com www.sva-architects.com

#### ADDENDUM 2

June 16, 2022

Project:	SANTIAGO CANYON COLLEGE BARRIER REMOVAL LOTS 2 & 7 CROSSWALKS Orange, CA
Owner:	RANCHO SANTIAGO COMMUNITY COLLEGE DISTRICT 2323 North Broadway, Suite 112, Santa Ana, CA 92706
Architect:	SVA Architects 6 Hutton Centre Drive, Suite 1150 Santa Ana, CA 92707
Project No.:	2021-40118

Note: The following revisions and clarifications to the Approved Documents (plans and specifications) shall become a part of the Contract Documents prior to Bid. The narrative descriptions listed for the changes are provided for general reference as to the revisions, and each revised drawing/specification/bid package/bid document included shall be reviewed for the full extent of revisions.

#### DRAWINGS

Delete the listed sheets below and replace them with the sheets attached as part of this addendum.

#### 1. LANDSCAPE:

- A. Added note "Protect-in-place existing tree and irrigation, and contractor to engage a qualified arborist for professional tree assessment. Tree protected-in-place subject to final report by hired Arborist and if tree is deemed appropriate for removal, the contractor will be responsible for tree work and cost." Refer to 'Lot 2 – Site Plan' on sheet L5.101.
- B. Added note "*Existing irrigation in this area to be removed and reconnected to accommodate new concrete curb.*" Refer to 'Lot 2 Site Plan' on sheet **L5.101**.
- C. Added symbols depicting new locations for two (2) relocated valves and have been located northwest of its existing location. Refer to 'Lot 2 Site Plan' on sheet **L5.101**.
- D. Added note "After rewiring of valves, reconnect irrigation wires as to make them operate in their original state. Restore and test irrigation operation as witnessed and accepted by the District Representative and/or design team." Refer to 'Lot 2 – Site Plan' on sheet L5.101.



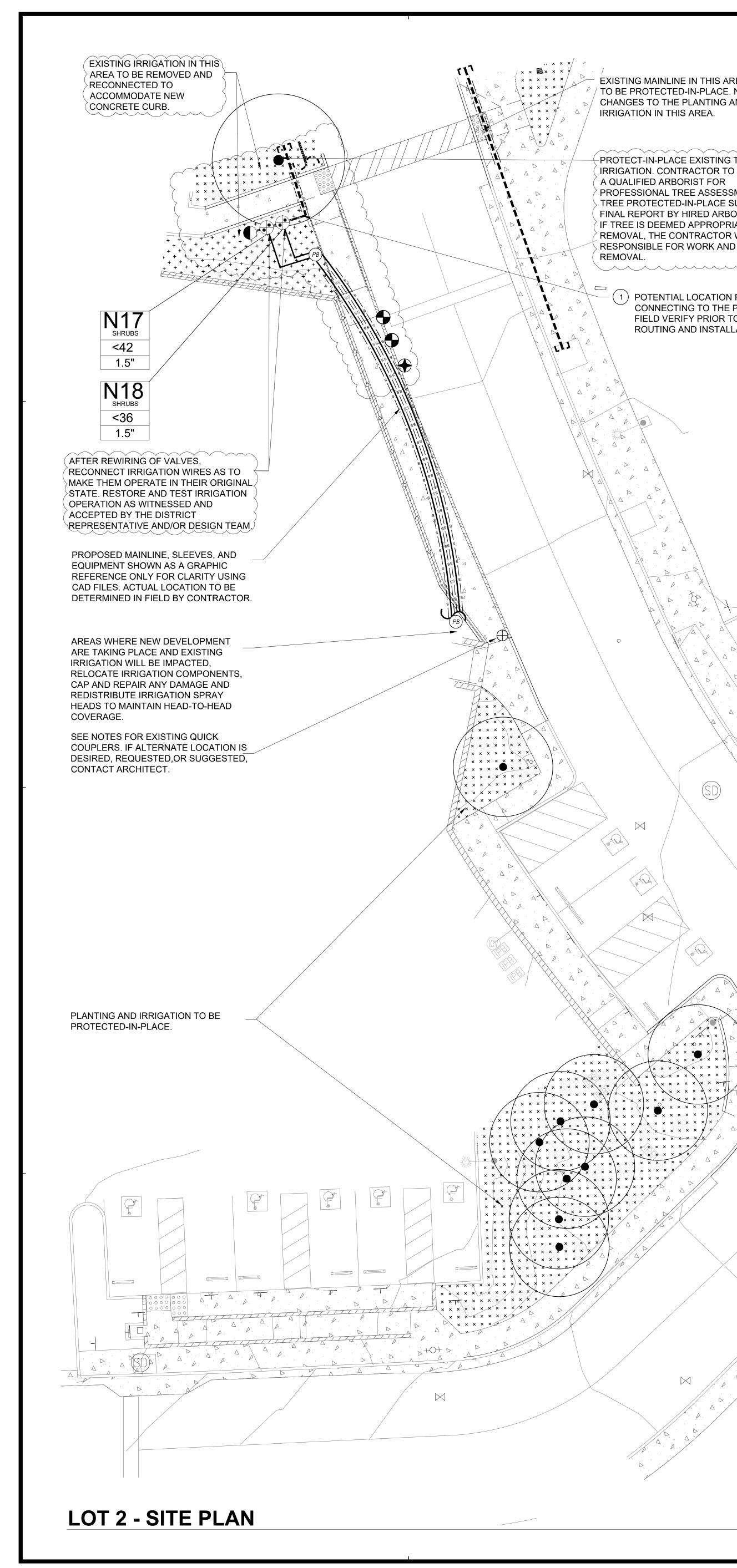
- E. Added note "After work has been completed, restore and test irrigation operation as witnessed and accepted by the District Representative and/or design team." Refer to 'Lot 7 – Site Plan' on sheet L5.101.
- F. Updated Irrigation Utilities and Irrigation Piping legends. Refer to revised 'Irrigation Utilities' and 'Irrigation Piping' legends on sheet **L5.101**.
- G. For specific tree protection procedures, excavation, and construction requirements, refer to revised **'Detail D Tree Protection'** on sheet **L5.401**.

Attachments: Revised Sheets: L5.101 and L5.401

**Reason**: Clarifications for bidders.

Distribution: District File

END OF ADDENDUM 2



EXISTING MAINLINE IN THIS AREA NEEDS TO BE PROTECTED-IN-PLACE. NO CHANGES TO THE PLANTING AND IRRIGATION IN THIS AREA.

PROTECT-IN-PLACE EXISTING TREE AND IRRIGATION. CONTRACTOR TO ENGAGE A QUALIFIED ARBORIST FOR PROFESSIONAL TREE ASSESSMENT. TREE PROTECTED-IN-PLACE SUBJECT TO FINAL REPORT BY HIRED ARBORIST AND IF TREE IS DEEMED APPROPRIATE FOR REMOVAL, THE CONTRACTOR WILL BE **RESPONSIBLE FOR WORK AND COST OF** REMOVAL.

1) POTENTIAL LOCATION FOR CONNECTING TO THE P.O.C. FIELD VERIFY PRIOR TO ROUTING AND INSTALLATION.

(SD)

/x /x ×

× × × ×  $\mathbf{x} \times \mathbf{x} \times \mathbf{x}$ 

) × × × × 🖝 × × ×

 $\bowtie$ 

\* \* \* \* <del>\*</del> \* \* \* 

\_\_\_\_\_

PLANTING AND IRRIGATION TO BE PROTECTED-IN-PLACE.

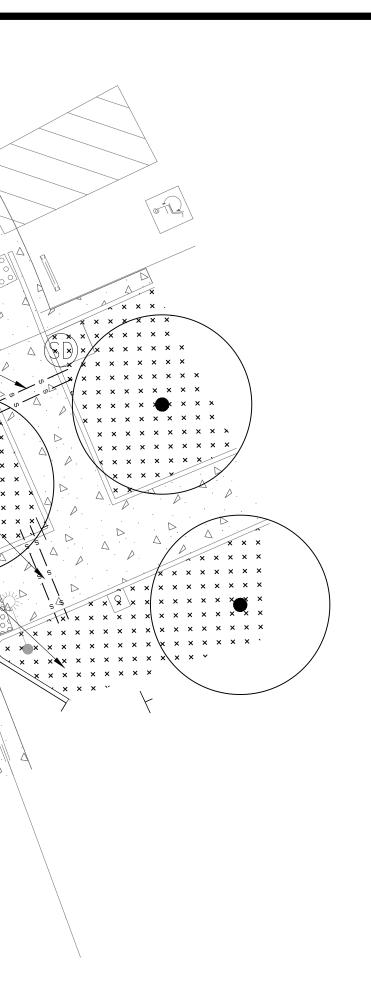
EXISTING SLEEVES AND LATERALS IN THIS AREA NEEDS TO BE PROTECTED-IN-PLACE. NO CHANGES TO THE PLANTING AND IRRIGATION IN THIS AREA.

AFTER WORK HAS BEEN COMPLETE, RESTORE AND TEST IRRIGATION OPERATION AS WITNESSED AND ACCEPTED BY THE DISTRICT REPRESENTATIVE AND/OR DESIGN TEAM.

LOT 7 - SITE PLAN

# **CLEARING NOTES**

- BEFORE ANY CONSTRUCTION OPERATIONS ARE INITIATED, THE INDIVIDUAL TREES TO BE PROTECTED SHALL BE CLEARLY TAGGED. THE ZONES BENEATH THE TREE CANOPY SHALL BE PROTECTED. SEE ARBORIST REPORT FOR PROPER TREE PROTECTION PROTOCOL.
- SHRUBS AND GROUND COVER PLANTS THAT ARE SHOWN FOR REMOVAL SHALL BE REMOVED COMPLETELY. ALL ROOTS THAT ARE OVER ONE-HALF INCH IN DIAMETER SHALL BE GRUBBED AND REMOVED TO 18" BELOW GRADE. ALL ROOTS WITHIN THE TOP 6" OF SOIL SURFACE SHALL BE REMOVED. DO NOT DISTURB ROOTS OF TREES SHOWN TO REMAIN.
- EXPOSED ROOTS OF EXISTING TREES TO REMAIN THAT ARE OVER 1-INCH IN DIAMETER SHALL BE INSPECTED BY A DISTRICT APPROVED ARBORIST TO DETERMINE IF CUTTING IS RECOMMENDED. ANY SUCH INDICATED ROOTS SHALL
- BE CUT CLEANLY WITH SHARP PRUNING TOOLS AND NOT BE RIPPED, TORN, OR CRUSHED. CONTRACTOR TO MARK ALL TREES FOR REMOVAL. DISTRICT TO INSPECT AN=D APPROVE MARKED TREES PRIOR TO DEMOLITION.



× × \)

× × × ×

x x x x x x x X X

//×××××××××/

× × × × × × × //

Nx x x x x x x x x x x

x x x x x x x x x

XXX X X X X X X X

🗶 🗙 🗙 🗙 🛪 🛪 🛪 🛪 🗡 //

XX × × × × × × X

IX X X X X X X X X

Ax x x x x x x x X

x x x x

Mx x x x x x x x

× × × × × × /

× × × × × × × ×

× × × × × × × //

FREE LEGEND				
SYM.				
•	TREE TO BE PROTECTED-IN-PLACE			
$\begin{array}{cccccccccccccccccccccccccccccccccccc$	LANDSCAPE AND IRRIGATION AREA TO BE PROTECTED			
	ROTECTED-IN-PLACE UNLESS OTHERWISE NOTED. STION AND DOESN'T HAVE A DEMOTION OR SYMBOL PLEASE CONTACT THE ARCHITECT.			
ENER	AL IRRIGATION NOTES			
THE IRRIGA	ATION CONTRACTOR SHALL FLUSH AND ADJUST ALL SPRINKLER HEADS AND VALVES FOR OPTIMUM			
COVERAGE	WITH MINIMAL OVERSPRAY ONTO WALKS, STREETS, WALLS, AND ETC.			
THE IRRIGA	ATION DESIGN IS DIAGRAMMATIC. ALL PIPING, VALVES, ETC. SHOWN WITHIN PAVED AREAS ARE FOR			
CLARIFICA	TION ONLY AND SHALL BE INSTALLED WITHIN PLANTING AREAS WHEREVER POSSIBLE.			
IT IS THE R	ESPONSIBILITY OF THE IRRIGATION CONTRACTOR TO BECOME FAMILIAR WITH ALL GRADE			
DIFFERENC	CES, LOCATION OF WALLS, RETAINING WALLS, STRUCTURES, AND UTILITIES. THE IRRIGATION			
CONTRACT	OR SHALL REPAIR OR REPLACE ALL ITEMS DAMAGED BY THEIR WORK. WORK SHALL BE COORDINATED			
WITH OTHE	R CONTRACTORS FOR THE LOCATION AND INSTALLATION OF PIPE SLEEVES THROUGH WALLS, UNDER			
ROADWAYS	S, PAVING, AND ETC.			
DO NOT WI	LLFULLY INSTALL THE SPRINKLER SYSTEM AS SHOWN ON THE DRAWINGS WHEN IT IS OBVIOUS IN THE			
FIELD THAT	UNKNOWN OBSTRUCTIONS, GRADE DIFFERENCES, OR DIFFERENCES ON SITE EXIST THAT ARE NOT			
SHOWN ON	I THE PLANS. SUCH OBSTRUCTIONS OR DIFFERENCES SHOULD BE BROUGHT TO THE ATTENTION OF			
THE OWNE	R'S AUTHORIZED REPRESENTATIVE. IN THE EVENT THAT NOTIFICATION IS NOT PERFORMED, THE			
IRRIGATION	N CONTRACTOR SHALL ASSUME FULL RESPONSIBILITY FOR ANY REVISIONS NECESSARY.			
ALL SPRIN	KLER EQUIPMENT NOT DETAILED OR SPECIFIED SHALL BE INSTALLED AS PER MANUFACTURER'S			
RECOMMEN	NDATIONS AND SPECIFICATIONS.			

- IRRIGATION MAINLINE AND APPURTENANCES LOCATION IS DIAGRAMMATIC. ALL IRRIGATION EQUIPMENT SHALL BE INSTALLED WITHIN THE LIMIT OF WORK, 18" OFF HARDSCAPE AND WITHIN PLANTING AREAS.
- IRRIGATION EQUIPMENT SHOWN OUTSIDE OF MAINTENANCE RESPONSIBILITY AREAS FOR CLARITY ONLY. ALL MAINTAINED AREA EQUIPMENT SHALL BE INSTALLED WITHIN THE LIMIT OF WORK. VERIFY ALL LAYOUT IN FIELD WITH OWNER'S AUTHORIZED REPRESENTATIVE.
- CONTRACTOR SHALL PROVIDE SLEEVING FOR ALL FUTURE PAVED AREAS INCLUDING FUTURE DRIVEWAYS, ROADWAYS, AS WELL AS ALL CURRENT PAVED AREAS, PATHS, ETC. VERIFY ALL SLEEVE LOCATIONS IN FIELD WITH OWNERS AUTHORIZED REPRESENTATIVE PRIOR TO STARTING WORK.
- CONTRACTOR SHALL EXERCISE EXTREME CAUTION WHEN WORKING WITHIN THE DRIPLINE OF EXISTING TREES. NO MECHANICAL TRENCHING WITHIN THE DRIPLINE OF THE EXISTING TREE WILL BE ALLOWED. CONTRACTOR SHALL REFER TO ARBORIST REPORT FOR ADDITIONAL PRECAUTIONS REQUIRED FOR THE EXISTING TREES.

# **GENERAL PLANTING NOTES**

- REFER TO THE WRITTEN SPECIFICATION.
- ANY TREE INDICATED ON A PLAN SHOULD BE CONSIDERED DIAGRAMMATIC. ALL LOCAL JURISDICTION STANDARDS AND SPECIFICATIONS SHOULD BE REVIEWED PRIOR TO PLANTING.
- 3. CONTRACTOR SHALL COVER ALL PLANTING AREAS WITH A 3" LAYER OF SHREDDED BARK MULCH.\
- 4. ALL LANDSCAPE AREAS SHALL SHEET FLOW @ 2% MINIMUM OR DRAIN TO AREA. DRAINS @ 1% MINIMUM PER CIVIL ENGINEERING PLANS.
- 5. SUBMIT MULCH SAMPLE WITH HORTICULTURAL SOILS REPORT PRIOR TO DELIVERY.
- CONTRACTOR SHALL REPAIR AT HIS OWN EXPENSE, ANY DAMAGE, WHETHER INSIDE OR OUTSIDE OF THE PROJECT LIMIT OF WORK, TO UTILITY SYSTEMS, SURFACE PAVEMENTS, FIXTURES, STRUCTURES, OR VEGETATION THAT IS NOT SPECIFICALLY INDICATED TO BE REMOVED AS PART OF THIS PLAN. ALL DAMAGED ITEMS SHALL BE REPAIRED TO THEIR ORIGINAL CONDITION, AS ACCEPTABLE TO THE OWNER.
- EXCEPT FOT EH MATERIALS INDICATED TO BE SALVAGED AND RELOCATED ON SITE, ALL CLEARED MATERIALS SHALL BECOME THE CONTRACTOR'S PROPERTY AND SHALL BE REMOVED AND DISPOSED OF LEGALLY OFF-SITE. SEPARATE RECYCLABLE MATERIALS PRODUCED DURING SITE CLEARING FROM OTHER NONRECYCLABLE MATERIALS. STORE OR STOCKPILE WITHOUT INTERMIXING WITH OTHER MATERIALS AND TRANSPORT THEM TO RECYCLING FACILITIES.

### **IRRIGATION UTILITIES**

- **POINT OF CONNECTION (P.O.C.) DOMESTIC SERVICE LINE by OTHERS.**
- EXISTING REMOTE CONTROL VALVE LOCATION, TO BE RELOCATED TO NEW LOCATION.
- EXISTING QUICK COUPLER VALVE LOCATION, TO BE RELOCATED TO NEW LOCATION.
- NEW REMOTE CONTROL VALVE LOCATION. FIELD VERIFY PRIOR TO INSTALL.
- NEW QUICK COUPLER VALVE, FIELD VERIFY PRIOR TO INSTALL
- (+)QUICK COUPLER VALVE TO BE REMOVED AND CAPPED.
- (PB) PULL-BOX FOR PVC LATERAL LINES.

AUTHORIZED REPRESENTATIVE.

- CONNECT NEW NON-PRESSURIZED LATERAL TO EXISTING SYSTEM.
- CAP NON-PRESSURIZED LATERAL. THIS SERVICES THE TREES THAT ARE BEING

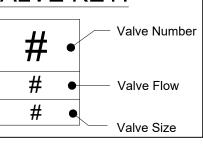
### **IRRIGATION PIPING**

REMOVED.

---- EXISTING PRESSURIZED IRRIGATION MAINLINE TO REMAIN. REROUTE FROM PREVIOUS VALVE LOCATIONS TO THE NEW LOCATIONS. PROPOSED PRESSURIZED MAINLINE, MATERIAL, SIZE, AND TYPE TO MATCH EXISTING. EXISTING NON-PRESSURIZED IRRIGATION WATER LINE TO REMAIN. REMOVE IRRIGATION AT TREES TO BE REMOVED AND CAP LATERAL.

PROPOSED NON-PRESSURIZED IRRIGATION WATER LINE, MATERIAL, SIZE, AND TYPE TO MATCH EXISTING. PROPOSED PVC PIPE SCH. 40 SLEEVING, TWICE THE DIAMETER OF PIPE OR WIRE BUNDLE CARRIED - EXTEND 18" BEYOND EDGE OF PAVING & PLACE BELOW ALL PAVING, HARDSCAPE, ETC., AND AS DIRECTED BY OWNER'S \_\_\_ o \_\_\_\_ o \_\_\_

# VALVE KEY:

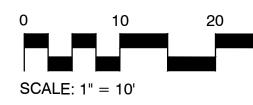


### **IRRIGATION POINT-OF-CONNECTION NOTES:**

CONNECT PROPOSED IRRIGATION MAINLINE TO EXISTING IRRIGATION MAINLINE IN THIS APPROXIMATE LOCATION. CONTRACTOR SHALL ROUTE NEW CONTROL WIRES FROM EXISTING CONTROLLER TO THE PROPOSED VALVES AND REPAIR AND REPLACE ANY DAMAGE AS RESULTING FROM TRENCHING, WIRE ROUTING, ETC.







UNDERGROUND SEVICE ALERT OF SOUTHERN CALIFORNIA

R

30 feet



# S RO NTS $\sim \Sigma$ ∞ ⊃ N Q Ó S D D D ΟZ **ک** ک 2 5 **0 N** ΣF ШS КZ **К** О **R** % BAR 1000


**REVISIONS:** DESCRIPTION DATE BID ADDENDUM NO. 2 06/16/2022 2022.04.14 DATE ISSUED:

**PROJECT NO:** 2021-40118 DSA APPLICATION NO: 04-120877 SCALE: As indicated SHEET L5.101 NUMBER: SHEET TITLE: LANDSCAPE IRRIGATION PLAN & PLANTING PLAN

ARCHITECTS

6 HUTTON CENTRE DR, SUITE 1150 SANTA ANA, CA 92707 T 949.809.3380 WWW.SVA-ARCHITECTS.COM

THIS DOCUMENT CONTAINS INFORMATION PROPRIETARY TO SVA ARCHITECTS NC. AND IS FURNISHED IN CONFIDENCE FOR THE LIMITED PURPOSE OF EVALUATION BIDDING OR REVIEW THIS DOCUMENT OR ITS CONTENTS MAY NOT BE USED FOR ANY OTHER PURPOSE AND MAY NOT BE REPRODUCED OR DISCLOSED TO OTHERS WITHOUT THE PRIOR WRITTEN CONSENT OF SVA ARCHITECTS INC. ALL RIGHTS RESERVED, © COPYRIGHT 2020.





KS

TS 2 & 7 CROSSW DOCUMENTS

O N N

₹'U

MOV

RE NS

ER CO

**R** %

DESCRIPTION

BID ADDENDUM NO. 2

DATE

06/16/2022

BARI 1000' 8045 E.

6 HUTTON CENTRE DR, SUITE 1150SANTA ANA, CA 92707T 949.809.3380WWW.SVA-ARCHITECTS.COM

THIS DOCUMENT CONTAINS INFORMATION PROPRIETARY TO SVA ARCHITECTS INC. AND IS FURNISHED IN CONFIDENCE FOR THE LIMITED PURPOSE OF EVALUATION, BIDDING OR REVIEW. THIS DOCUMENT OR ITS CONTENTS MAY NOT BE USED FOR ANY OTHER PURPOSE AND MAY NOT BE REPRODUCED OR DISCLOSED TO OTHERS WITHOUT THE PRIOR WRITTEN CONSENT OF SVA ARCHITECTS INC. ALL RIGHTS RESERVED, © COPYRIGHT 2020.